Strictly Confidential For Addressee Only

Valuation study of property located along Varthur Road, Whitefield, Bangalore

Report for

Elbit Plaza India Management
Services Private Limited &
Plaza Centers N.V.

Report Date

18 March 2020





Executive Summary

Property located on Varthur Main Road, Whitefield, Bangalore		
Valuation Date:	31 December, 2019	
Valuation Purpose:	Financial Statements Reporting (IFRS)	
Location / Situation:	The land parcel admeasuring 54.38 acres, located on Varthur Road, Whitefield (hereafter refer as 'the subject property'). The subject property is a part of Whitefield micro market. Carmel Incor Heights, Myhna Maple, Brigade Woods, Brigade Utopia are some of the prominent residential developments in the vicinity of the subject property. The subject micro market is self-sufficient in nature with a good mix of commercial, residential and hospitality developments and quality social infrastructure.	Internal view of the subject property
Description:	The subject property is currently at land stage admeasuring 54.38 acres. It is irregular in shape and has presence of drain and vegetation within the premises. The subject property currently has access through Varthur Main Road which lies towards west of the subject property. Varthur Lake also lies in the west of the subject property. The subject property enjoys good frontage (~1,100 ft.) as informed by the client. The permissible Building height is 72 m. as per area statement shared by the client.	Internal View of the subject property
Land Area:	54.38 acres	
Tenure:	Freehold	
Market Value	Land Sale Comparison Method: INR 2,061 Million Discounted Cash Flow Method: INR 1,979 Million Mantri Deal Value: INR 2,421 Million (As of Valuation Date)	Access to the subject property
This summary is strictly confidential to the addressee. It must not be copied, distributed or considered in isolation from the full report		



TABLE OF CONTENT

Executive	Summary	
A VAL	UATION REPORT	3
A VAL		
I	Instructions	
2	Conflicts of Interest	
3	Basis of Valuation	
4	Assumptions, Departures, and Reservations	
5	Inspection	
6	Sources of Information	
7	General Comment	
8	Confidentiality	
9	Disclosure and Publication	
10	Authority	
П	Third Party Claim Indemnity	
12	Limitation of Liability	
13	Third Party Claim Indemnity	
14	Anti-bribery & Anti-corruption	
15	Valuation	7
B BAN	IGALORE CITY OVERVIEW	9
I	Bangalore City overview	10
2	Bangalore City Real Estate market overview	
3	Connectivity	
4	Infrastructure Initiatives	
5	Bangalore City commercial market overview	
6	Bangalore City residential market overview	
	RO-MARKET OVERVIEW	
l .	Micro-market Overview	25
	PERTY REPORT	
1	Property located on Whitefield Road, Bangalore	
1.1	Site Details	
1.2		
1.3	Environmental Considerations	
1.4	Town Planning and Statutory Considerations	
1.5	Title	
1.6	Strength and Weakness Analysis	
E VAL	UATION METHODOLOGY AND COMMENTARY	31
L	Valuation Methodology and Commentary	32
1.1	Valuation	46
Appendix I:	Property Location Map	47
Appendix 2:	Property Photographs	
Appendix 3:	Information Supplied	
Appendix 4:	Instructions (Caveats & Limitations)	50



Cushman & Wakefield (India) Pvt Ltd

4th Floor, Pine Valley, Embassy Golf Links

Business Park, Intermediate Ring Road,

Bangalore, India 560 071

To: Elbit Plaza India Management Services Private Limited & Plaza

Centers N. V.

Assignment: Valuation of property located on Varthur Main Road, Whitefield,

Bangalore

Valuation Date: 31 December 2019

Report Date: 18 March 2020

A VALUATION REPORT

I Instructions

Appointment

We are pleased to submit our report to Elbit Plaza India Management Services Private Limited & Plaza Centers N. V. which has been prepared for Aayas Trade services private Limited (Hereinafter referred to as "Client"), The properties and interests valued are detailed in Part E of this report. As informed by client the purpose of this valuation is for Financial Reporting hence we understand that this valuation will be used in Financial Statement Reporting Purposes (IFRS) by the client.

The exercise has been carried out in accordance with the instructions (Caveats & Limitations) detailed in Part E of this report. The extent of our professional liability to you is also outlined within these instructions.

2 Conflicts of Interest

We confirm that there are no conflicts of interest in our advising you on the value of the subject property under the assumed conditions as instructed.

3 Basis of Valuation

We understand from our discussion with the client, that the basic intention of the exercise is to assess the value of the subject property in its current state (their condition on the date of the site visit).



Therefore, the valuation of the property has been carried out using the 'Discounted Cashflow Method' and 'Land Comparable Method'.

4 Assumptions, Departures, and Reservations

We have prepared our report on the basis of the assumptions within our instructions (Caveats & Limitations) detailed in Part E of this report. The area details, the status of ownership, property address, development plan, the status of approval etc has been provided to us by the client.

5 Inspection

The subject property was inspected internally and externally from ground level on 7th January 2020 by Rutika Ganvir, Senior Manager and Aditya Patil, Associate, Valuation & Advisory, Cushman & Wakefield (India) Pvt. Ltd. No measurement survey has been carried out by C&WI. We have relied entirely on the site areas provided to us by the client. We have assumed that these are correct.

Sources of Information

Information on comparable properties for the purpose of this study has been gathered from CWI Research, real estate developers and property websites.

7 General Comment

A valuation is a prediction of price, not a guarantee. By necessity, it requires the valuer to make subjective judgments that, even if logical and appropriate, may differ from those made by a purchaser, or another valuer. Historically it has been considered that valuers may properly conclude within a range of possible values.

The purpose of the valuation does not alter the approach to the valuation.

Property values can change substantially, even over short periods of time, and so our valuation could differ significantly if the date of valuation was to change. If you wish to rely on our valuation as being valid on any other date you should consult us first.

Should you or the borrower contemplate a sale, we strongly recommend that the property is given proper exposure to the market. You should not rely on this report unless any reference to tenure, tenancies and legal title has been verified as correct by your legal advisers.



8 Confidentiality

The contents of this Report are intended to be confidential to the addressees and for the specific purpose stated. Consequently, and in accordance with current practice, no responsibility is accepted to any other party in respect of the whole or any part of its contents.

9 Disclosure and Publication

You must not disclose the contents of this valuation report to a third party in any way without first obtaining our written approval to the form and context of the proposed disclosure. You must obtain our consent, even if we are not referred to by name or our valuation report is to be combined with others. We will not approve any disclosure that does not refer sufficiently to any Special Assumptions or Departures that we have made.

10 Authority

CLIENT acknowledges and agrees that C&WI's services hereunder (including, without limitation, the Reports itself and the contents thereof) are being provided by C&WI solely to and for the benefit of CLIENT and no other party. If CLIENT desires to use the Report or C&WI's name in any offering or other investment material, then (a) C&WI will require, and CLIENT must provide or cause to be provided, an indemnification agreement in C&WI's favor, given by parties reasonably satisfactory to C&WI, and (b) CLIENT will obtain C&WI's consent to the references in such materials to the Report.

11 Third Party Claim Indemnity

C&WI endeavors to provide services to the best of its ability and in bonafide good faith. The Report issued shall be only for use by the CLIENT. In the event CLIENT provides a copy of the Report to, or permits reliance thereon by, any person or entity not authorized by C&WI in writing to use or rely thereon, CLIENT hereby agreed to indemnify and hold C&WI, its affiliates and their respective shareholders, directors, officers and employees, harmless from and against all damages, expenses, claims and costs, including reasonable attorneys' fees, incurred in investigating and defending any claim arising from or in any way connected to the use of, or reliance upon, the Report by any such unauthorized person or entity. C&WI disclaims any and all liability to any party other than CLIENT.

12 Limitation of Liability

Subject to the terms and conditions of the engagement letter / master agreement, C&WI's total aggregate liability to CLIENT arising in connection with the performance or contemplated performance of the services herein, regardless of cause and/or theory of recovery, shall be limited to an aggregate



sum not exceeding the total fees paid to C&WI by CLIENT hereunder. C&WI shall not be liable under any circumstances for any pure economic loss, loss of profit, loss of business, depletion of goodwill, in each case whether direct or indirect or consequential or any claims for consequential loss compensation whatsoever which, arise out of or in connection with services provided under this engagement.

CLIENT acknowledge and agree that C&WI's responsibility is limited to CLIENT and use of C&WI's work product (including, without limitation, the Report and contents therein) by third parties shall be solely at the risk of CLIENT and/or any such third parties.

13 Third Party Claim Indemnity

C&WI endeavors to provide services to the best of its ability and in bonafide good faith. The Report issued shall be only for the use by Client, its group companies, auditors and other professionals engaged by the Client. In the event Client provides a copy of the Report to, or permits reliance thereon by, any person or entity not authorized by C&WI in writing to use or rely thereon, Client hereby agreed to indemnify and hold C&WI, its affiliates and their respective shareholders, directors, officers and employees, harmless from and against all damages, expenses, claims and costs, including reasonable attorneys' fees, incurred in investigating and defending any claim arising from or in any way connected to the use of, or reliance upon, the Report by any such unauthorized person or entity. C&W disclaims any and all liability to any party other than Client

14 Anti-bribery & Anti-corruption

Both Parties represents, warrants and undertakes that:

They are familiar with applicable Indian Anti-Corruption Laws under this Agreement including but not limited to Prevention of Corruption Act 1988 and will ensure that neither it nor any of its officers, directors, shareholders, employees and agents or any other person acting under its implied or express authority will engage in any activity, practice or conduct which would constitute an offence under, or expose or potentially expose either Party to any direct or indirect liability, under Applicable Anti-Corruption Laws;

The AAYAS TRADE SERVICES PVT. LTD has been duly intimated of C&W's Global anti-corruption policies ("C&W Anti-Corruption Policies").;

The AAYAS TRADE SERVICES PVT. LTD has been duly intimated that C&W is governed by the Foreign Corrupt Practices Act, 1977 (FCPA) and UK Bribery Act 2010 (UKBA) which are United States Federal Law and an act of Parliament of the United Kingdom respectively, that prohibits



companies and their employees worldwide from any form of bribing foreign government officials (including facilitation payments, etc.) to obtain or retain business or otherwise. It is further stated that C&W does not give or receive improper payments, facilitation payments to/from any organization or person including a government official, and does not do so during the course of providing services to its AAYAS TRADE SERVICES PVT. LTD.

It is further agreed that breach of any of the above undertakings shall be deemed to be a material breach of the Agreement and in case C&W is insisted upon or asserted by AAYAS TRADE SERVICES PVT. LTD to violate any of the above said undertakings including C&W Anti-Corruption Policies in any form or manner, on pretext of business relationship or otherwise, C&W shall have a discretionary right to terminate this Agreement without any liability or obligation on part of C&W.

Such termination of this Agreement shall not in any way prejudice the rights and obligations (including payment for the services delivered under this Agreement) already accrued to C&W, prior to such termination.

15 Valuation

Market Value

Market Value is defined as 'The estimated amount for which an asset or liability should exchange on the date of valuation between a willing buyer and a willing seller in an arms-length transaction after proper marketing wherein the parties had each acted knowledgeably, prudently and without compulsion.' (VS 3.2 Red Book 7th Edition).

Market Value Assuming Vacant Possession

In our opinion, the market value of the proposed freehold interest in the property:

Market Value the Property		
Discounted Cash Flow Method	INR 1,979 Million	
Land Comparable Method	INR 2,061 Million	
Mantri Deal Value	INR 2,421 Million (As of Valuation Date)	

It may be noted that this is approximate value estimation. Actual achievable value may vary in the range of +/- 5 % depending on space usage, buyer profiles, and case-to-case transaction peculiarities



Signed for and on behalf of Cushman & Wakefield India Pvt. Ltd.

Somy Thomas, MRICS

Managing Director

Valuation & Advisory

India

WAKEFIELD TO WAKEFIELD DY

Joseph Ajith

Senior Manager

Valuation & Advisory

Hyderabad

Rutika Ganvir

Senior Manager

Valuation & Advisory

Bangalore

Aditya Patil

Associate

Valuation & Advisory

Bangalore



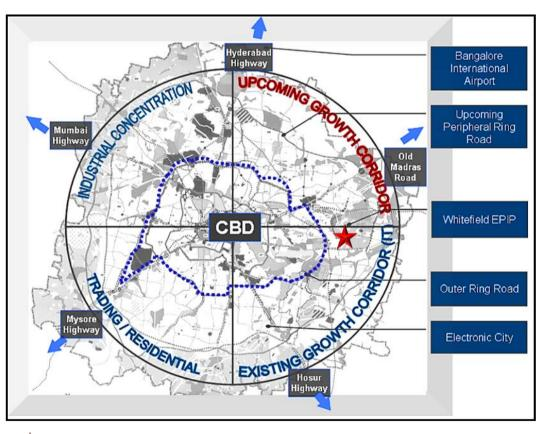
BANGALORE CITY OVERVIEW



Bangalore City overview

Bangalore is the capital of the State of Karnataka and is located in the south-east of the state. The total area of Bangalore district is 2,196 sq. km.¹. The city, known as Silicon Valley of India, has emerged as a favourite IT/ITeS destination over the last 10 - 12 years. Home to companies such as Microsoft, Yahoo, Wipro, Infosys, IBM, GE, Google, Accenture, TCS etc, the city has been the front runner in attracting technology companies.

Apart from successfully attracting IT/ITeS companies, Bangalore is considered to be a Biotech destination as well. Bangalore houses some of the most prominent biotechnology research institutions of India such as Indian Institute of Science and National Centre for Biological Resources. The other industries in Bangalore are related to manufacturing of Aircraft, Earthmoving Equipment, Watches, Garments, Silk, Machine Tools amongst others.





Source: C&WI Research

⁽Source: Census of India, 2011)



The city has the presence of prominent educational institutions such as Indian Institute of Management, Indian Institute of Science, National Law School and a number of engineering/medical colleges offering talent pool to the existing corporations.



2 Bangalore City Real Estate market overview

The real estate development has evolved from the center of the city, with the Core Business District (MG Road) located at the center of the city. The development pattern of the city is undergoing a significant shift with development shifting from the central areas to the peripheral areas, mainly along the south-eastern corridor owing to the IT/ITeS companies and the northern corridor due to the International Airport at Devanahalli. These corridors have witnessed large-scale commercial as well as residential developments.

Eastern corridor comprising Whitefield, Outer Ring Road (Sarjapur – Marathahalli) and south-eastern corridor comprising Hosur Road represents the largest clusters of IT/ITeS companies in Bangalore. These peripheral areas have accounted for approximately 60% - 70% of the aggregate leasing in the city. The CBD and Off CBD locations lose out to the suburban and peripheral locations because of the lack of large contiguous spaces.

The International Airport at Devanahalli has led to a spurt in development along the northern quadrant of Bangalore. Numerous residential and commercial projects are under development in this micro market.

The western and north-western corridors of Bangalore city have been concentrated with industries. The major industrial presence is represented by Peenya Industrial Area along Bangalore-Tumkur road (NH-4). The south-western corridor has been a trading and residential hub with industrial presence being mainly represented by the Bidadi Industrial Development Area along the Bangalore-Mysore state highway.

The development of Ring Roads is expected to boost real estate developments in the city. The development of the Outer Ring Road has contributed to the connectivity of the peripheral areas of the city. Further, a Peripheral Ring Road ("PRR") of about 110 km is proposed around Bangalore at a radial distance between 2.80 to 11.50 km from the existing Outer Ring Road and 14 to 22 km from the city center. The south-west corridor of the PRR of about 41 km is already operational. The PRR will link major highways at Tumkur Road, Mysore Road, Old Madras Road, and the Hosur Road.

The total Grade A commercial office space stock in the city is approximately 143.19 million sq. ft. as on Q3 2019, the largest in the country and the IT/ITeS sector has been the main demand driver for all other asset class such as residential, retail and hospitality.



3 Connectivity

Bangalore being the IT/ITeS hub of India has good connectivity to other cities of the country. It has good connectivity through all the three modes (rail, road, and air) of inland transportation.

Infrastructure	Description	
Airport	The Kempegowda International Airport (earlier known as Bangalore International Airport) located at Devanahalli started operations since May 2008. The airport currently has a capacity to handle 22 million passengers every year. The movement of the airport to North Bangalore has resulted in the development of this section as the new growth corridor of the city. On 14th December 2013, another terminal - Terminal IA spread over 150,500 sq. m. has become operational, which has increased the capacity of the airport to approximately 22 million passengers every year from 12 million passengers. The renaming of the international airport took place on 14th December 2013, along with the opening of the new terminal. The second runway which recently became operational have an advanced instrument landing system of the CAT-III (B) specification.	
Roads & Highways	Bangalore is connected to various locations in Karnataka and other states via state and national highways respectively. National Highways connecting Bangalore to- NH 4 - Maharashtra NH 7- Tamil Nadu in the south and Andhra Pradesh in the north NH 48- Andhra Pradesh via Doddaballapur NH 207- Tamil Nadu via Anekal in the south and to Andhra Pradesh via Hoskote in the north NH 209- Coimbatore in Tamil Nadu via Kanakapura State Highways connecting Bangalore to- SH 17- Mysore SH 82- Andhra Pradesh SH 96 - Kolar	



Infrastructure	Description
Railways	Bangalore is one of the well-connected cities in southern India via rail. It has both meter gauge and broad gauge rail services. In all, the city has four railway stations i.e. Bangalore City railway station, Bangalore Cantonment railway station, KR Puram railway station and Yeshwanthpur railway station.
Elevated Expressway	NHAI has constructed approximately 22 km long, elevated, six-lane expressway, connecting Hebbal to Trumpet Loop Junction near Kempegowda International Airport. The travel time from Hebbal to the International Airport is reduced to approximately 30 minutes from I hour due to the expressway.

Source: C&W Research



4 Infrastructure Initiatives

The government of Karnataka has initiated various infrastructure projects which are expected to have a significant impact on the growth of Bangalore city. At present, some of these projects are still in the planning stage. The projects are aimed at introducing international standard infrastructure into the city, which is also a key necessity for the balanced growth of the city. The same has been highlighted in the table below.

Projects	Description	Impact on the Subject property
Metro Rail Project	The project is to be developed in two phases covering a total distance of approx. I 14.4 km across the city. The first phase comprising approx. 42.3 km consists of two corridors of double lines- the east-west corridor and the north-south corridor while the second phase is planned to be of approx. 72 km. The first leg of the first phase of the project stretches 6.7 km (from MG Road to Byappanahalli) and has been operational from 20 October 2011. Another 9.9 km stretch of metro line connecting Sampige Road to Peenya Industrial Area became operational from 1st March 2014. On 30th April 2016, the east-west corridor (Byappanahalli to Mysore Road) became fully operational. Three new lines under Phase II viz. RV Road to Bommasandra and Gottigere-IIM-B to Nagavara got cabinet approval. The RV Road to Bommasandra line is under construction and is proposed to have 16 stations. The second line between Gottigere-IIM-B and Nagavara is proposed to have 18 stations with six elevated and 12 underground stations. The third line which is the Outer Ring Road will span 19.5 km with 13 elevated stations from KR Puram to Silk Board Junction, the line is expected to be complete by 2021. BMRCL is also planning to extend the IIM-B (Gottigere) — Nagavara line to the international airport. However, there are no definite timelines for the line extending till airport.	The completion of the second phase of the Metro will improve the connectivity of the subject property as the nearest Metro station would be located approximately 4 km from the subject property.



Projects	Description	Impact on the Subject property
	The extension of the east-west corridor from Byappanahalli – Whitefield is proposed to have 14 stations and the construction of this line will be taken up in Phase II of the project.	
Peripheral Ring Road	A Peripheral Ring Road (PRR) of about 110 km length is proposed around Bengaluru at a radial distance between 2.80 to 11.50 km from the existing Outer Ring Road and 14 to 22 km from the city center. The PRR will link major highways at Tumkur Road, Bellary Road (NH 7), Old Madras Road, Hosur Road and Mysore Road. The project is at land acquisition stage. Due to development of a tolled road by Nandi Infrastructure Corridor Enterprise ("NICE") on PPP basis close to the PRR, we understand that the state government is in discussion to develop the northern segment of PRR only since the demand for the southern segment is expected to be met by the NICE road.	The PRR is expected to improve connectivity to other parts of the city.
High Speed Rail Link (HSRL)	The government of Karnataka has proposed a High-Speed Rail Link (HSRL) project connecting CBD area to the airport. This will cover approximately 33 km with four stations at Cubbon Road (Terminal Station), Hebbal, Yelahanka, and International Airport (Terminal Station). The Cubbon Road station is proposed as a City Air Terminal (CAT) station with facilities for baggage and flight check-in, and the Terminal Station at the airport is proposed to be an underground station at the forecourt of Passenger Terminal Building. The HSRL will run parallel to the under-construction expressway.	The HSRL would not have direct impact on the subejct property.
Widening of NH 7	The Government has proposed widening of the existing highway from Hebbal. The same is at planning / land acquisition stage.	The widening of NH 7 would not have direct impact on subject property.

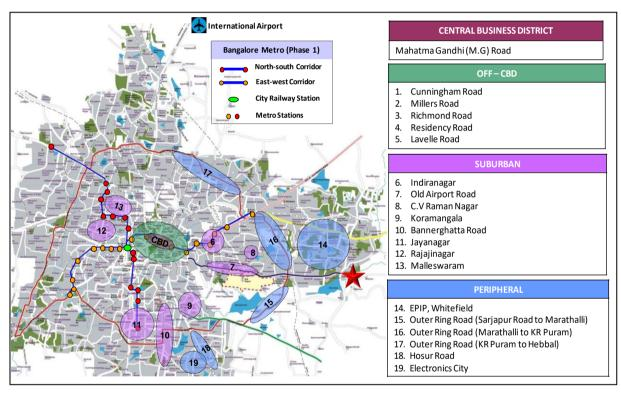
Source: C&WI Research



5 Bangalore City commercial market overview

There are primarily four commercial clusters in the city – namely 'Central Business District' (CBD), Off CBD, Suburban and Peripheral region as can be seen in the map below. Peripheral segment is the largest segment for the city and can be sub divided into –

- Whitefield
- ORR (Sarjapur Road K. R. Puram)
- ORR (Hebbal) & North Bangalore
- Electronic City, Hosur and Mysore Road







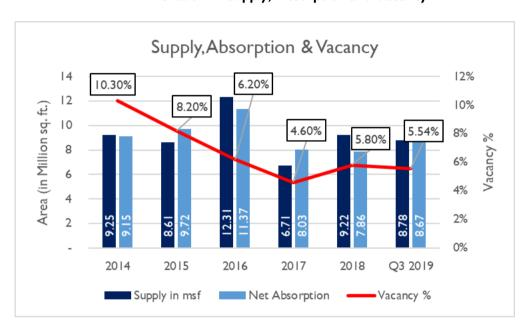
The following table provides the classification of the locations in Bangalore into CBD / Off CBD, Suburban Business District and Peripheral Business District.

Micro-market	Locations included	Nature
Central Business District (CBD) and Off Central Business District (Off CBD) Suburban Business District (SBD)	MG Road, Lavelle Road, Infantry Road, Vittal Mallya Road, Palace Road, Residency Road, Millers Road, Richmond Road, Queens Road, Cunningham Road, Ulsoor Road, Kasturba Road, Victoria Road, Brigade Road, Murphy Road. Koramangala including Adugodi (Hosur Road), Bannerghatta Road up to Outer Ring Road, Indiranagar, Hosur Road (till Silk Board Junction) Airport road including Intermediate Ring Road, CV Ramannagar, JP Nagar, Jayanagar and Old Madras Road.	Being the foremost commercial business district of Bangalore, it houses major banks, financial institutes, insurance companies, few corporate and IT/ITeS companies. As of Q3 2019, the CBD and Off-CBD market has a total Grade A stock of approximately 6.5 million sq. ft. The vacancy rate as of Q3 2019 is approximately 2.7%. During 2019, the CBD / Off CBD market attracted rentals in the range of INR 90-180 /sq. ft. / month depending on the quality of space and location. Located at a distance of 5 – 7 km from the CBD, these locations house many medium sized IT/ITeS companies. As of Q3 2019, the stock of Grade A office space in suburban markets is approximately 27.36 million sq. ft. and Vacancy in the suburban markets as of Q3 2019 is approximately 5.8%. During 2019, the Suburban market attracted rentals in the range of INR 85 – 160 / sq. ft. / month, based on the type of property and the location.
Peripheral Business District (PBD)	Whitefield, Electronic City, Outer Ring Road (Hebbal Flyover – Sarjapur Road), Hosur Road (From Silk Board Junction – Electronic City), Hebbal and Bellary Road (including Yelahanka & Jakkur)	Peripheral locations currently account for 60 – 70% of the city's absorption due to availability of large contiguous spaces. As of Q3 2019, the Grade A stock in these markets is approximately 109.32 million sq. ft. Vacancy in these markets as of Q3 2019 is approximately 5.6%. During 2019, the peripheral market attracted rentals in the range of INR 60 – 100 / sq. ft. / month, based on the type of property and the location.



Supply, absorption and vacancy Trends -

There has been steady addition and absorption of office spaces in Bangalore and in the micro market since 2006. In the last 6-7 years, as compared to the major cities in India like, Mumbai, Delhi, Pune, Kolkata, Chennai & Hyderabad, Bangalore has witnessed the highest quantum of office space absorption. The below chart represents the Grade A supply, absorption and vacancy trend for the city since 2014.



Grade A - Supply, Absorption and Vacancy

A snapshot of the supply, absorption and vacancy trend (only Grade A) for the city is as below -

- The total stock of non captive commercial office space in Bangalore as of Q3 2019 is approximately 143.19 million sq. ft. (Grade A office space).
- The total gross absorption of commercial office space in Bangalore during 2018 has been approximately 15.47 million sq. ft. and as of Q3 2019 the city witnessed a gross absorption of approximately 13.2 million sq. ft.
- The supply of commercial office space during the calendar year 2018 was approximately 9.3 million sq.
 ft. and as of Q3 2019 there was a supply of approximately 8.78 million sq. ft.
- The expected commercial office space supply in Bangalore in the next 2 3 years is expected to be approximately 24.7 million sq. ft.
- The vacancy level for office space in Bangalore as of Q3 2019 was approximately 5.54%.



6 Bangalore City residential market overview

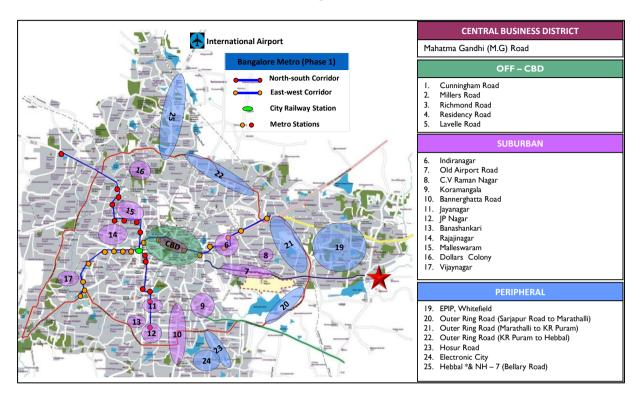
Bangalore is a favoured IT/ITES destination in India. A combination of various factors has led to the current high economic activity levels in the city – the government initiatives to attract investments, significant improvement in the quality of real estate developments and the favourable business environments especially for the IT/ITES sector.

The rapid economic and commercial development driven by IT/ITES sector has created large sized middle and upper middle level social group with high disposable income level. The emergence of this social group (higher disposable income) has triggered demand for residential properties. This increasing local and expatriate population in the city has necessitated the development of a large number of residential developments around the city. Developers have sensed the demand and thus it has resulted in large scale residential development. These developments can be segregated into multi-storey apartment developments, plotted developments, independent bungalows and villa development.

Due to limitation of space and increasing capital values in the CBD/Off CBD/Suburban areas, new residential developments have been witnessed in the peripheral regions. This is a parallel development with shifting away of commercial development from Central Bangalore towards peripheral locations. The peripheral areas have the availability of land for lifestyle developments in terms of theme-based projects. Demand for residential space in the peripheral areas has increased during the last few years, primarily due to the preference of immigrating IT/ITES professionals for proximity to work places and lesser expensive accommodation as compared to central areas of the city.



The classification of residential market of Bangalore is as under:







In the current scenario the walk-to-work concept has been gaining relevance specially to overcome the traffic difficulties of the city. Large integrated developments have been planned in the city to cater to such demand.

The residential developments in Bangalore can be categorized as under:

Location	Profile Capital Value (INR per sq. ft)
Central	The central part of Bangalore includes micro markets like Lavelle Road, High End Development Off Palace Road, Off Cunningham Road, Ulsoor Road and Richmond Capital value – 18,000 Road. Central Bangalore comprises a mix of independent bungalows 30,000 and Mid End and flats and apartment projects. The apartment projects are majorly Development Capital value concentrated off Cunningham Road and Off Palace Road. – 9,500 – 14,500
Off Central	Micro markets like Frazer town, Benson Town, Richards Town, Dollars High End Development Colony, Cox Town, Indiranagar, Vasanth Nagar and HRBR form the Capital value – 8,000 – Off Central Suburbs of Bangalore. The above micro markets are some I1,500 and Mid End of the oldest developed micro markets of Bangalore and comprise Development Capital value majorly independent bungalows and flats with a very few apartment – 7,500 – 9,500 projects. The residential developments in these micro markets are relatively old owing to the paucity in availability of land parcels to facilitate any new development.
South	Areas like Koramangala, Outer Ring Road, Bannerghatta Road, JP Nagar, High End Development Sarjapur Road, HSR Layout and BTM Layout form the prominent South, Capital value – 9,000 – South Eastern and South Western micro markets of Bangalore. Micro 12,500 and Mid End market locations of Koramangala, JP Nagar, HSR and BTM Layout Development Capital comprise of independent houses and flats while locations like value – 5,500 – 7,500. Bannerghatta Road, Outer Ring Road and Sarjapur Road have witnessed the development of large apartment projects. Most of the newer developments are concentrated towards Outer Ring Rd & Sarjapur Rd.
East	Marathahalli, Whitefield and Old Airport Road fall in East Bangalore, Old High End Development Airport road comprise independent houses and apartments and Capital value – 7,500 – Whitefield and Marathahalli comprise a good blend of independent 11,500 and Mid End



Location	Profile	Capital Value
		(INR per sq. ft)
	houses, flats, apartments, villaments and villa projects. The high-end	Development Capital
	developments in Whitefield are majorly in the form of villa developments.	value – 4,600 – 6,600
	Hebbal, Yelahanka, Jakkur, Devanahalli, Bellary Road, Jalahalli,	High End Development
	Doddaballapur Road, Malleshwaram and Rajajinagar fall in the Northern	Capital value – 8,000 –
	part of the city. While Malleshwaram and Rajajinagar are some of the	12,500 and Mid End
	oldest developments in Bangalore comprising majorly independent	Development Capital
North	houses, flats and apartment projects; micro markets like Hebbal,	value – 5,500 – 7,500
Norui	Devanahalli, Doddaballapur Road, Yelahanka and Jakkur are considered	
	as the upcoming growth corridors of the city (after the relocation of	
	Bangalore International Airport to Devanahalli) and comprise a good	
	blend of independent houses, apartment, villas and plotted developments	
	majorly in the mid – luxury segments.	
	Mysore Road and Uttarahalli Main Road fall in the western part of the	Mid End Development
West	city.	Capital Value – 4,000 –
		5,000



C MICRO-MARKET OVERVIEW



Micro-market Overview

Whitefield located in East Bangalore has the presence of the Export Promotion Industrial Park zone (Approximately 650 Acres) with the existence of companies in the field of IT/ITES and manufacturing. The area houses over 400 companies, prominent amongst which are Oracle, SAP, TCS, Cap Gemini, GM, Nipuna, GE, HUL, iGate, Aviva, 24*7, HCL Perot Systems, Intel etc. Development in Whitefield was initiated by Karnataka Industrial Area Development Board (KIADB) by forming a consortium with Singapore based developer Ascendas to develop International Tech Park Limited (ITPL), which is now known as International Tech Park Bangalore (ITPB). ITPB was the first Grade A office space development in the country. Since then the micro-market has been one of the most prominent commercial micromarkets of the city, accounting for as high as 40 - 50% of city's commercial absorption during the initial period.

In terms of commercial development, the micro market has campus style developments and standalone commercial establishments. The campus style developments are both captive and non-captive in nature. Some of the prominent commercial developments in the micro market are HM Tech Park, Kalyani Platina Tech Park, Sigma Soft Tech Park, International Tech Park Bangalore (ITPB), RMZ NXT, and GR Tech Park among others.

The commercial development led to a series of residential, retail and hospitality developments. The residential development includes a mix of villas, plotted development and apartments by both big and small developers like Brigade, Sobha, Prestige, Adarsh, Citilight, Kristal and Golden Nest among others in mid and high end segment. Some of the prominent development in the micro market would include Veracious Rosedale, Veracious Lansdale, Brigade Harmony, Brigade Cosmopolis, Habitat Crest, Sobha Habitech, Adarsh Palm Meadows, Prestige Park view and Alembic Urban forest among others.

In terms of retail, the micro-market has a mix of standalone developments and malls (at various stages of development). Currently the micro-market is self-sufficient, with the presence of good social infrastructure of schools, colleges and hospitals.

The micro market also has several hospitality developments in both 4-star and 5-star segment. Some of the prominent hospitality developments in the micro market are Holiday Inn & suites, Sherwood Suites Hotel, Oakwood Residences, MGM Mark and Royal Orchid Suites among others. Whitefield is connected to the major parts of the city through Old Airport Road and Outer Ring Road. The connectivity of the micro market is slated to improve after the construction of the Peripheral Ring Road.







D PROPERTY REPORT

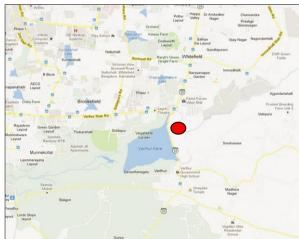


Property located on Whitefield Road, Bangalore

The subject property was visited and inspected on 07 January 2020 by Rutika Ganvir, Senior Manager and Aditya Patil, Associate, Valuation & Advisory, Cushman & Wakefield (India) Pvt. Ltd.







I.I Location

General

The land parcel admeasuring 54.38 acres, located on Varthur Road, Whitefield (hereafter refer as 'the subject property'). The subject property is a part of Whitefield micro market. Sobha Dream acres, Prestige Ozone, Prestige lakeside Habitat, Brigade Cosmopolis are some of the prominent residential developments in the vicinity of the subject property. The subject micro market is self-sufficient in



nature with a good mix of commercial, residential and hospitality developments and quality social infrastructure.

Communications

The subject property is well connected to major locations in the city via road networks. The distance of the subject project from major developments in its vicinity is as follows:

- Approximately 18 km from MG Road
- Approximately 23 km from Kempegowda Bus Stand
- Approximately 23 km from Bangalore City Railway Station
- Approximately 39 km from Kempegowda International Airport (earlier known as Bangalore International Airport)

The location map of the subject property is attached in Appendix 1.

1.2 Site Details

Area

According to the information supplied to us by the client, the area details of the subject property are as following:

Land Area 54.38 acres

Description & Layout

The subject property is currently at land stage admeasuring 54.38 acres. It is irregular in shape and has presence of drain and vegetation within the premises. The subject property currently has access through Varthur Main Road which lies towards west of the subject property. Varthur Lake is also located towards west of the subject property. The subject property enjoys good frontage (~1,100 ft.) as informed by the client.

Services

The site is connected to roads, electricity and sewerage services.

Ground Conditions

There is no evidence of adverse ground conditions at the property or immediate vicinity.



1.3 Environmental Considerations

We have not carried out any investigations or tests or been supplied with any information from client or from any relevant expert that determines the presence or otherwise of pollution or contaminative substances in the subject property or any other land (including any ground water).

1.4 Town Planning and Statutory Considerations

We have not made formal search but have generally relied on verbal enquiries and any informal information received from the Local Planning Authority. Our Report is on current use / current state basis of the subject property and we have not considered any government proposals for road widening or Compulsory Purchase / Acquisition, or any other statute in force that might affect the subject property.

1.5 Title

a. Address	Property located on Varthur Main Road, Whitefield, Bangalore	
b. Tenure	Freehold	
c. Nature of use & Zoning	Residential Zone	

Unless disclosed to us to the contrary and recorded in the Property Report – Part D, our report is on the basis that the subject property possesses a good and marketable title and is free from any unusually onerous encumbrances. We have not checked and verified the title of the subject property.

1.6 Strength and Weakness Analysis

The Strength and Weakness matrix below (for the subject property) is aimed at capturing the essence of the general site and location features.

Strengths	Weaknesses	
 The subject micro market has a good blend of commercial, residential and retail segments of real estate Established commercial micro market of the city. Hence, it is witnessing positive residential demand and price appreciation 	 Subject property is located opposite to Varthur lake and has presence of Nalas, thus limiting the development due to the buffer zone as defined in Revised Master Plan (RMP) 2015 	
Opportunity	Threats	
Connectivity to micro market is slated to improve after the completion of Peripheral Ring Road and second phase of Metro line	Increasing residential competition in the micro market	



E	VALUATION	METHODOLOGY	AND COMMENTARY
	VALUATION	MEINODOLOGI	AND COMMENTANT



Valuation Methodology and Commentary

Subject property spread across total land extent of 54.38 acres is currently a vacant land and for the purpose of arriving at the value of the property, we have adopted the Land Sale Comparison Method and Discounted Cash Flow Method.

Discounted Cash Flow Method (DCF): This method has been used to arrive at the indicative value of the project. The cash flow associated with the project, for a certain period, are determined based on the supply and demand for the property in the subject micro market and the net cash flow derived are discounted at an appropriate discount rate to arrive at the Net Present Value (NPV) of the project. The project is being evaluated on an as-is where-is basis and the valuation is based on NPV of total revenue net of all operating expenses and profit margin.

Based on the information provided by client, a residential apartment development with total saleable area of 5.45 million Sq. ft is proposed on the subject property post accounting for the RMP 2015 buffer zone norms and we have considered the same to arrive at the market value using the discounted cashflow. We are of the opinion that the proposed apartment development will be the highest and best use of the property after accounting for the RMP 2015 buffer zone norms.

Further as per the information provided by client the total permissible height in the subject property is 72 metres. Considering the above-mentioned saleable area of 5.45 million sq. ft, the resultant height to be achieved is 66 metres and the same is within the permissible limit.

Land Sale Comparison Method: Current market value of land is arrived by benchmarking the subject land parcel with comparable land parcels quoted or transacted in that subject location. The sale price of comparable properties similar to the subject property is analyzed and the sale prices adjusted to account for differences in the comparables to the subject property to determine the value of the subject land parcel. The premiums and discounts are based on our interaction with various stake holders in the industry and our past experience of undertaking valuations and not on any scientific methods.



Summary & Conclusion - Land sale comparison method

We have compared the site to other comparable lands in the subject micro market. Basis the premium and discount on parameters like accessibility, frontage, location, neighbourhood profile, contiguous land parcel, FSI, shape and topography etc. We have arrived at the land value of INR 5,389 Million (INR 99 Million per acre).

The subject property also has presence of Rajkulewas (Nalas) and as per Revised Master Plan (RMP) 2015 the buffer zone of 50m from the centre of the primary Rajkulewas, 25m from the centre in the case of secondary Rajkulewas and 15m from the centre in the case of tertiary Rajkulewas has to be maintained.

As there are multiple setback areas due to the presence of lake and Rajkulewas (Nalas), it is important to understand the extent of area that will be affected by the presence of lakes and Rajkulewas. We have considered two scenarios. In Scenario I, we have assumed that the subject property is a plain land parcel and there is no buffer zone applicable on account of RMP 2015 buffer zone norms. In Scenario 2, subject property is impacted by presence of drain and lake and setback as per RMP 2015 buffer zone norms are applicable. As per the layout map and area statement shared by client, in scenario I, total FAR area is 7,262,541 sq. ft. and in scenario 2 total FAR area is 5,451,600 sq. ft. Hence, we understand that ~25% of saleable area is getting reduced on account of RMP 2015 buffer zone norms.

Scenario	Unit	Area
FAR area without any buffer	Sq. ft.	7,262,541
FAR area with RMP 2015 buffer norms	Sq. ft.	5,451,600

We have not done any measurement or survey to verify the same and we have completely relied on information provided by client. However, based on our market experience, we are of the opinion that the information provided by client, reasonably accounts for the buffer zone requirements as per RMP 2015 buffer zone norms. Accordingly, we have taken the discount of 25% to account for the impact of RMP 2015 buffer zone norms. Hence, the land value is arrived at INR 4,042 Million (INR 74 Mn per acre).

As informed by the client, Mantri Developers Private Limited is the minority stakeholder in the project having 10% undivided interest in the subject property. This scenario of having minority stakeholder in the project is very case specific and there may not be market benchmarks to arrive at a discount. The



transaction value will entirely depend on the negotiation between the two parties and interest level of the buyer.

To arrive at the value of subject property, a discount of 20% is applied on account of the following -

- 10% discount on account of proportionate reduction in the land area due to minority stake.
- 10% discount to be applied to account for the presence of minority stakeholder in the project.

As highlighted, the discount applied can vary depending on each situation and it is difficult to put an exact number, however we believe this is an indicative discount percentage which can be used. Post applying the discount of 20%, the land value is arrived at INR 3,233 Million (INR 59 Mn per acre).

As per 2015 master plan the subject property is under yellow / residential zone. However as per the Revised Master plan for Bangalore - 2031 (Draft), the subject property falls under Open Space/ Parks/ Recreation zone. We understand that there will be cost, time and effort involved to get the subject property converted to yellow zone again. In case of transaction in the present condition, if we offer a discount of 5-10%, there could be limited buyers willing to purchase the property on current state and convert the same to residential. However, if we offer a discount in the range of 20-25%, there will be enough buyers to purchase the land and get it converted, as it sufficiently incentivises them for their time and effort. Therefore, to account for the same and considering the subject property location and present site characteristics, we have used the discount rate of 25% to arrive at the value.

We understand from the client (Aayas Trade Services Private Limited) that it has filed a petition/application with NCLT as an operational creditor, to initiate corporate insolvency resolution process under Chapter II of Part II of the Insolvency and Bankruptcy Code, 2016 against Mantri Developers Private Limited (Developer) for non-fulfilment of its payment obligations to the client. The litigation does not have any bearing on the title of the subject property as it is a litigation arising out of contractual obligation for payments, therefore the litigation could delay the marketability of the subject property but it would not impact the intrinsic value of the property.

We are of the opinion that it would take approximately 6-9 months for the settlement of issue. Hence on account of the same we have considered a discount of 15% towards the pending NCLT issue.

Hence, the land value is arrived at INR 2,061 Million (INR 38 Mn per acre).

"Basis our discussion with the Client we understand that the Client (Aayas Trade Services private Limited) has filed a petition/application with NCLT as an operational creditor to initiate corporate insolvency resolution process under Chapter II of "The Insolvency and Bankruptcy Code, 2016" for



non-payment of payment obligations by the Developer (Mantri developers Private Limited) to client. Since the subject property is jointly owned by client and developer, the developer being dragged into the NCLT insolvency resolution process would negatively affect the marketability of the property. It would be difficult to get a buyer in the current circumstances without the full cooperation of the developer. Therefore, for the current assessment, we have assumed that the developer would cooperate/support with the client for the sale of the property".



Comparable Method	Subject Property	Comparable I	Premium (+)/ Discount (-)	Comparable 2	Premium (+)/ Discount (-)	Comparable 3	Premium (+)/ Discount (-)	
Location and Address Varthur Main Road		Near Galaxy	Frillium	Near Disha Cer	itral Park	Near Gunjur Palya		
Land Area (in Acres)	54.38	12		8		9		
Distance from the Subject Property	N/A	5.5 km		6.2 km		7.2 km		
Land Use	Residential	Resident	ial	Resident	al	Residential		
Conversion	Converted	Convert	ed	Convert	ed	Converte	d	
Abutting Road Width	100 ft.	40 ft.		40 ft.		30 feet		
Accessibility	SH 35	Internal R	oad	Balagere R	oad	Internal Road - Gunju	ır Palya Road	
Frontage (approx.)	I I 00 feet	100 fee	t	500 fee	t	500 feet		
Shape of Property	Irregular	Irregula	r	Regular		Regular		
FSI permissible	3.25	2.25		2.25		1.75		
Per SFI	894.44	1136		1728		1587		
Freehold/Leasehold	Freehold	Freehold	d	Freehold	i	Freehold		
Quoted/Transacted		Quoted Q4	2019	Quoted Q4	2019	Quoted Q4	2019	
Capital Rate (INR Mn/ Acre)		100		152		109		
		Premium	/ Discount					
Freehold/Leasehold	Freehold	Freehold	0%	Freehold	0%	Freehold	0%	
Frontage (approx.)	II00 feet	I 00 feet	10.0%	500 feet	5%	500 feet	5.0%	
Accessibility	100 ft.	Internal road	15.0%	Balagere Road	5.0%	Internal Road - Gunjur Palya Road	10%	
FSI permissible	3.25	2.25	10.0%	2.25	10%	1.75	15%	
Location and Neighbourhood profile	Opposite to Varthur Lake	near Sobha Precast	5%	near ORR	-5%	Near Gunjur Palya	10%	
Contiguous Land Parcel	Non Contiguous	Contiguous	-5%	Contiguous	-5%	Contiguous	-5%	
Size	54.38	12.0	-20%	8.0	-25%	9.0	-25%	
Land Use	Residential	Residential	0%	Residential	0%	Residential	0%	
Negotiation (Trans/Quote)		Quoted Q4 2019	-15.0%	Quoted Q4 2019	-15.0%	Quoted Q4 2019	-15.0%	
Total Premium/ Discount			0.0%		-35.0%		-10.0%	
Approximate Value (INR Million/Acre)		100		99	•	98		
<u> </u>	Applicable Lan	d Value (INR Mn./acre))				9	
	Applicable	FSI Value (INR/sft)					1,22	
	•	d value (INR Mn)				5,38		
	Discount on account of l		norms (%)			2.		
Lar	nd Value after discount for RM		. , ,	e)				
Prese		:						
	3,2							
Discou								
		2,4						
		15						
	Total lan	d value (INR Mn)					2,06	



The following parameters have been considered to arrive at the land value of the subject property.

- **Freehold**/ **Leasehold**: A freehold property commands a premium over a leasehold property. The subject property and all the comparables are freehold in nature. Therefore, no premium/ discount has been provided to the subject property.
- Frontage Property with a higher frontage commands a premium vis-a-vis a property with lower frontage. The subject property has a frontage of approximately 1,100 feet and the comparable 2 and 3 have frontage of approx. 500 feet. which is less than half the frontage of subject property. Therefore, a premium of 5% has been provided to the subject property to account for Frontage. Comparable 1 has a frontage of approx. 100 feet which is significantly lower than that of subject property. Therefore, a premium of 10% has been accorded to the subject property for higher frontage.
- Accessibility A good accessibility facilitates commercial and residential development. Therefore, a property with better accessibility trades at a premium in the market. Subject property has a road width of approx. 100 ft. and the accessibility attributes are superior than that of comparable I & 3. Hence, subject property would command a premium of 15% over comparable I and approx. 10% over comparable 3. Further, comparable 2 has slightly inferior accessibility attributes vis-à-vis subject property in terms of road width. Therefore, a premium of 5% has been accorded to the subject property.
- **FSI** Typically a higher FSI will draw higher floor area in the development which commands a premium over a lesser FSI. As per the BDA Revised Master Plan-2015² and information shared by the client, we understand that the proposed width of road abutting the subject property is 45 m. and hence an FSI of 3.25 is applicable. However, comparables I & 2 have lower FSI. Therefore, the subject property would command a premium of approx. 10%. Further, comparable 3 has significantly lower FSI vis-à-vis the subject property. Therefore, subject property would command a premium of approx. 15% on account of the same.
- Location and Neighbourhood Profile Proximity of the property to benchmark sites, view facets, etc. determine the attractiveness of the location. Neighbourhood profile is determined by the presence of irregular / unorganized activities around the subject property.
 The neighbourhood profile and location of the comparable 3 is inferior to that of subject

-

 $^{^2}$ Please find attached the Map in Appendix I

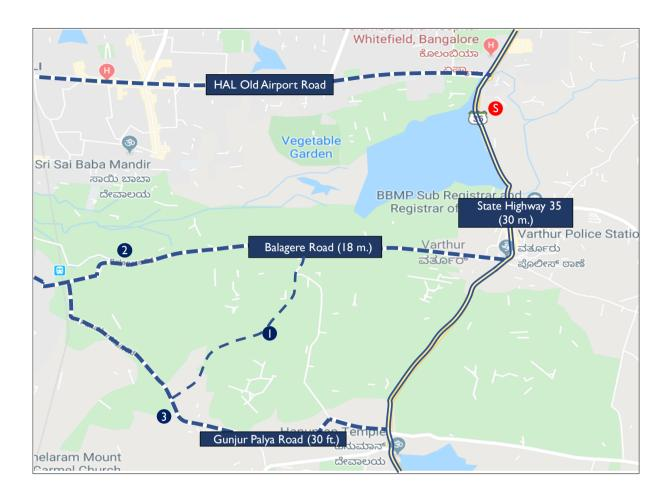


property. Therefore, a premium of 10% has been given to the subject property to account for the same. The neighbourhood profile and location of subject property is slightly better than that of comparable 1. Hence, it would command a premium of 5%. However, Comparable 2 is located closer to Outer Ring Road and thus enjoys superior neighbourhood profile vis-à-vis the subject property. Therefore, subject property would attract a discount of approx. 5% on account of the same.

- Contiguous Land Parcel- A contiguous property trades at a premium as compared to a
 non-contiguous property. All the Comparables are contiguous land parcels while the subject
 property is non-contiguous. Therefore, the subject property has been discounted by 5% on
 account of the same.
- **Size** A larger property due to its ticket size trades at a discount as compared to a smaller property. Comparable 1, 2 & 3 are all significantly smaller in size than the subject property. Therefore, the subject property has been discounted by 20%, 25% & 25% respectively on account of the same.
- Zoning & Conversion Conversion of a property involves time and cost and therefore a
 property which is already converted for the intended use, trades at a premium vis-a-vis a
 property which is not converted. The subject property and comparables 1, 2 and 3 are having
 same land use. Hence, no adjustment has been done.
- Negotiation Typically, the quoted prices in the market have a negotiation margin of 10% 15% incorporated (based on our discussion with brokers). The prices of the comparables 1, 2 and 3 are quoted in nature. Therefore, the subject property has been discounted by 15% to account for the negotiation margin in the price for all the comparables.



Land Comparable Map:





Summary & Conclusion - Discounted Cash Flow Method

To arrive at the market value of the subject property using the DCF method, we have made the following assumptions -

- As per area statement and layout map shared by the client, the subject property is spread over a total of 54.38 acres of which total area of 14 acres and 38.8 Guntas fall under buffer zone.
- As per area statement shared by the client, the subject property will have apartment development with total saleable are 5,451,600 sq. ft.
- The FSI of the land which is falling under buffer zone (14 acres and 38.8 Guntas) is loaded on to the apartment development.
- As informed by the client, permissible FSI is 3.25 (considering the widening of the existing access road), however, FSI of 2.44 is achieved after accounting for the RMP 2015 Buffer zone requirements.
- For the pending NCLT issue. We are of the opinion that it would take approximately 6-9
 months for the settlement of issue. Hence on account of the same we have considered a delay
 of 6 months to commence the construction work.
- As informed by the client, the minority share of the developer is 10% of the share of the total saleable area and the same is accounted in the current valuation.
- As per the Revised Master plan for Bangalore 2031 (Draft), the subject property falls under Open Space/ Parks/ Recreation zone. We understand that there will be cost, time and effort involved to get the subject property converted to yellow zone again. To account for the same, we have used the discount rate of 25% to arrive at the value.
- Basis the assumptions mentioned above and elaborated further in the report, the Net Present
 Value for Owner is arrived at INR 1,979 Million.



Spatial Assumptions

SPATIAL ASSUMPTIONS						
Component	Unit	Apartments				
% age composition	%	100%				
Land Area	Acres	54.00				
Land Area (Developable)	sq. ft.	23,52,240				
FSI	#	3.25				
Total Developable area	sq. ft.	54,51,600				
Total Developable area	sq. ft.	54,51,600				
Minority Share of Mantri	%	10.0%				
Net Saleable BUA - Owner	sq. ft.	49,06,440				
# of Units	#	3,802				
No. of units	#	3,802				
Built Up Area per Unit	sq. ft.	1,291				
Car parkings	Total No.of Car parks	5,702				

Cost Assumptions

COST ASSUMPTIONS						
Component	UNIT	A partments				
Base cost of Construction	INR/sq. ft. (Saleable)	2,700				
Overheads	% of Base Cost	5.0%				
Contingency	% of Base Cost	5.0%				
Professional Fees	% of Base Cost	2.0%				
Yearly escalation in cost	% of Base Cost	3.0%				
Total construction cost	INR Million	18,298				
Wt avg construction cost	INR/sq. ft. (Saleable)	3,729				
Administration / Marketing costs	% of sale consideration	2%				
Total Operating Cost	INR Million	1,006				
Total Project Cost	INR Million	19,304				

Revenue Assumptions

REVENUE ASSUMPTIONS						
Component	Unit	A partments				
Current Sale Rate	INR/sq. ft.	5,370				
% Rise in Saleprice YoY	%	5%				
Parking Sale Value	INR/Unit	150,000				
Club House and other charges	INR/unit	250,000				
Initial deposit	% of sale value	20%				
Average selling price	INR/sq. ft. (Saleable Area)	6,838				



Discount Rate

Discount Rate						
Component						
Discount Rate	25.0%					

Cash Flow

CASHFLOWS	Period	0	1	2	3	4	5	6	7	8	9	10	Ш	12	13	
CASHFLOWS	Year	Dec-19	Dec-20	Dec-21	Dec-22	Dec-23	Dec-24	Dec-25	Dec-26	Dec-27	Dec-28	Dec-29	Dec-30	Dec-31	Dec-32	TOTAL
CAPEX																
Apartments	INR Million	-	-	-	(1,180.5)	(1,418.6)	(1,461.2)	(1,720.0)	(1,771.6)	(1,824.8)	(1,879.5)	(1,935.9)	(1,994.0)	(2,053.8)	(1,057.7)	(18,297.7)
OPEX																
Apartments	INR Million	-	-	-	(71.1)	(74.7)	(100.8)	(117.6)	(123.5)	(129.6)	(136.1)	(100.0)	(105.0)	(31.5)	(16.5)	(1,006.5)
TOTAL OUTFLOW	INR Million	-	-	-	(1,251.6)	(1,493.3)	(1,562.0)	(1,837.6)	(1,895.1)	(1,954.4)	(2,015.6)	(2,035.9)	(2,099.0)	(2,085.3)	(1,074.3)	(19,304.2)
DEPOSITS																
Apartments	INR Million	-	-	-	474.0	497.7	671.9	783.9	823.I	864.2	907.4	667.0	700.3	210.1	110.3	6,709.9
Revenue																
Apartments	INR Million	-	-	-	643.I	2,035.6	2,121.9	2,888.8	2,646.3	3,046.1	2,967.9	2,924.3	3,372.1	3,313.9	1,930.9	27,890.9
TOTAL INFLOW	INR Million	-	-	-	1,117.1	2,533.3	2,793.8	3,672.6	3,469.4	3,910.3	3,875.4	3,591.3	4,072.4	3,524.0	2,041.2	34,600.9
NET CASHFLOWS	INR Million			-	(134.6)	1,040.0	1,231.8	1,835.0	1,574.3	1,955.9	1,859.7	1,555.3	1,973.4	1,438.7	967.0	15,296.7
PROJECT CASHFLOWS	INR Million	-	-	-	(134.6)	1,040.0	1,231.8	1,835.0	1,574.3	1,955.9	1,859.7	1,555.3	1,973.4	1,439	967	15,296.7
NPV	INR Million	2638														
TOTAL PROJECT VALUE	INR Million	2638														
Discount on account of																
change of Zoning from	%	25%														
Open Space / Parks to	/6	25%														
Residential																
Land Value	INR Million	1979														

Scheduling

CCLIEDINING	Period	0	- 1	2	3	4	5	6	7	8	9	10	Ш	12	13
SCHEDULING	million sq. ft. Year	Dec-19	Dec-20	Dec-21	Dec-22	Dec-23	Dec-24	Dec-25	Dec-26	Dec-27	Dec-28	Dec-29	Dec-30	Dec-31	Dec-32
CONSTRUCTION															
Apartments		0%	0%	0%	8%	9%	9%	10%	10%	10%	10%	10%	10%	10%	5%
Phase I	1.23	0%	0%	0%	30%	35%	20%	15%	0%	0%	0%	0%	0%	0%	0%
Phase II	1.23	0%	0%	0%	0%	0%	15%	25%	30%	20%	10%	0%	0%	0%	0%
Phase III	1.23	0%	0%	0%	0%	0%	0%	0%	10%	20%	25%	25%	20%	0%	0%
Phase IV	1.23	0%	0%	0%	0%	0%	0%	0%	0%	0%	5%	15%	20%	40%	20%
Total	4.91	-	-	-	0.37	0.43	0.43	0.49	0.49	0.49	0.49	0.49	0.49	0.49	0.25
PROJECT TOTAL	100% %	0%	0%	0%	8%	9%	9%	10%	10%	10%	10%	10%	10%	10%	5%
PROJECT TOTAL	4.91 million sq. ft.	-	-	-	0.37	0.43	0.43	0.49	0.49	0.49	0.49	0.49	0.49	0.49	0.25
SALES															
Apartments	4.91	0%	0%	0%	8%	8%	10%	11%	11%	11%	11%	8%	8%	2%	1%
Phase I	1.23	0%	0%	0%	35%	35%	20%	10%	0%	0%	0%	0%	0%	0%	0%
Phase II	1.23	0%	0%	0%	0%	0%	25%	40%	25%	10%	0%	0%	0%	0%	0%
Phase III	1.23	0%	0%	0%	0%	0%	0%	0%	25%	40%	25%	10%	0%	0%	0%
Phase IV	1.23	0%	0%	0%	0%	0%	0%	0%	0%	0%	25%	25%	35%	10%	5%
Total	4.91	0.00	0.00	0.00	0.43	0.43	0.55	0.61	0.61	0.61	0.61	0.43	0.43	0.12	0.06
PROJECT TOTAL	4.91 million sq. ft.	-	-	-	0.43	0.43	0.55	0.61	0.61	0.61	0.61	0.43	0.43	0.12	0.06



Apartment sale price analysis:

Comparable Method	Subject Property	Comparable I	Premium(+)/ Discount(-)	Comparable 2	Premium(+)/ Discount(-)	Comparable 3	Premium(+)/ Discount(-)	Comparable 4	Premium(+)/ Discount(-)
Name of Development		Incor Carme	0	Brigade V		Myhna N		Brigade U	
Developer		Incor Infrast		Brigade (•	Myhna Pro	•	Brigade G	
Base Rate(INR/sq. ft.)		6,39		6,59	-	4,69		5,100	
Quote/Transacted		Quot	te	Quo	te	Quo	te	Quot	e
		I	Parameters to	arrive at premium	(+)/discount(-)				
Location	Opp Varthur Lake	Near Forum Value Mall	0%	ITPL Main Road	-5.0%	Varthur	10%	Varthur	10%
Neighbourhood Profile	Mixed	Mixed	0%	Mixed	0%	Residential	5%	Residential	5%
Quote/Sale/Lease		Quote	-5.0%	Quote	-5.0%	Quote	-5.0%	Quote	-5.0%
Ready/ Under Construction	Under Planning	Under Construction	-5.0%	Under Construction	-5.0%	Under Construction	-5%	Under Construction	-5%
Developer Grade	Grade A	Grade A	0.0%	Grade A	0%	Grade A	5.0%	Grade A	0.0%
Quality of Development	Good	Good	0%	Good	0%	Average	5%	Good	0%
Approvals & Infrastructure inside the site	Not Available	Approval obtained	-10.0%	Approval obtained	-10.0%	Approval obtained	-10.0%	Approval obtained	-10.0%
Accessibility	Good	Good	0%	Average	10.0%	Average	10%	Average	10%
Total premium/discount			-20.0%		-15.0%		15.0%		5.0%
Approximate Capital value (on									
carpet area) (INR/ sq. ft.) for			5,119		5,602		5,404		5,355
subject property									
Average Capital value (INR/ sq. ft.)	5,370								

The following parameters have been considered to arrive at the value of apartment units in subject property:

- Location A good location facilitates commercial and residential development. The subject property and Comparable I are located in a similar location and hence no premium or discount has been provided. Comparables 3 & 4 have inferior locational attributes vis-à-vis subject property. Therefore, subject property would command a premium of approx. 10%. However, comparable 2 has superior locational attributes vis-à-vis subject property. Therefore, subject property has been discounted by 5%.
- Neighbourhood Profile Proximity of the property to benchmark sites, view facets, etc. determine the attractiveness of the location. Neighbourhood profile is determined by the presence of irregular / unorganized activities around the subject property. Comparable I & 2 have mixed developments in neighbourhood and are similar to that of subject property. Hence, no premium or discount has been provided. However, comparable 3 & 4 have few residential and unorganized retail developments in neighbourhood while the subject property has organized mixed developments in the surrounding. Therefore, subject would command a premium of approx. 5% on account of the same.
- Quote / Sale / Lease Generally a negotiation is available on the quoted price for properties.
 Since, all the comparables are quoted in nature, we have given a 5% discount on the quoted price.



- Ready / Under Construction Generally, ready to move in properties command a premium
 over under construction properties. All the comparable properties are under construction and
 the subject property is still in the planning stage. Therefore, we have provided a discount of 5%
 on account of construction status.
- Developer Grade Projects by established Grade A developers command a premium over projects by Grade B developers in the same location. Comparables 1, 2 and 4 are projects by reputed Grade A developers. Therefore, no premium or discount is assigned to the subject property over these comparables. However, comparable 3 is being developed by a developer who is less established compared to that of subject property. Therefore, we have provided a premium of 5% to the subject property.
- Quality of Development Projects with better quality of construction and the fit and finish of the units command a premium over projects with lower quality. Comparables 1, 2 and 4 have good quality and we expect a similar product in the subject property. Therefore, no premium or discount is assigned to the subject property over these comparables. However, subject property is expected to have better quality than comparable 3. Hence, a premium of 5% has been provided to subject property.
- Approvals & Infrastructure— Obtaining approvals for development of a property involves time and cost and therefore a property which is already approved by authorities for the intended use, can command a premium as there might not be any delays in the project completion due to approvals. All the comparable properties are under various stages of construction and hence would have already received approvals. The subject property is yet to receive approvals in order to begin the construction. Therefore, we have provided a discount of 10% to subject property considering the cost and time involved in getting approvals.
- Accessibility & Frontage The subject property has a good frontage along its access road. Comparable I also has similar accessibility attributes to that of subject property. Hence, no premium or discount has been provided. However, comparables 2, 3 & 4 have inferior accessibility attributes vis-à-vis the subject property. Therefore, subject property would command a premium of approx. 10% on account of the same.



Valuation of property from sale of CCD to developer

Realizable value (INR Mn.)	2421
Discount for presence of minority share in the property	10%
Total Payment yet to be received (INR Mn.)	2690
Payment by MDPL (INR Mn.) - As per Client info	870
Particulars	Upto 31 Dec, 2019

- As per the Restated Amendment Agreement dated 16th March 2018 provided to us by the client, the developer Mantri Developers Private Ltd (MDPL) had agreed to purchase CCDs from the client.
- As informed by the client, the developer had agreed to pay a total of INR 3,560 Million through the purchase of CCDs for acquiring the 90% stake the client holds in the SPV. Further, approx. INR 870 Million has already been paid by the developer as on 31st December 2019 and INR 2,690 Million is yet to be received by the Client. The same was supposed to be paid by August 2019 but developer has not made the payment. For the non- payment of the payment obligations, client has filed a petition/application with NCLT as an operational creditor to initiate corporate insolvency resolution process under Chapter II of "The Insolvency and Bankruptcy Code, 2016" for non-payment of payment obligations by the Developer (Mantri developers Private Limited) to client.
- Further, we have considered a discount of 10% due to the presence of minority shareholding in the SPV keeping in mind the reservations of a third-party buyer to deal with such a structure.
- Based on these above assumptions, the fair value of the proposed interest in the SPV is INR 2,421
 Million.



I.I Valuation

Market Value Assuming Vacant Possession

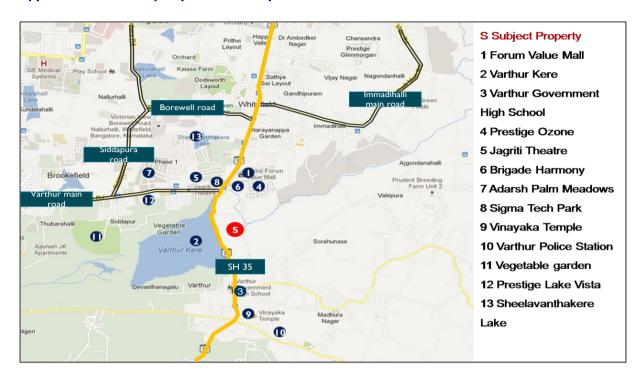
In our opinion, the market value of the proposed freehold interest in the property:

Market Value the Property						
Discounted Cash Flow Method	INR 1,979 Million					
Land Comparable Method	INR 2,061 Million					
Mantri Deal Value	INR 2,421 Million					

It may be noted that this is approximate value estimation. Actual achievable value may vary in the range of +/- 5 % depending on space usage, buyer profiles, and case-to-case transaction peculiarities



Appendix I: Property Location Map



Revised Master Plan 2015- Proposed land use map - Planning district 316 (Varthur)





Appendix 2: Property Photographs



View of the entrance for subject property



Internal view of the subject property



View of the drain inside subject property



Internal view of the subject property



Internal road of the subject property



Access road of the subject property

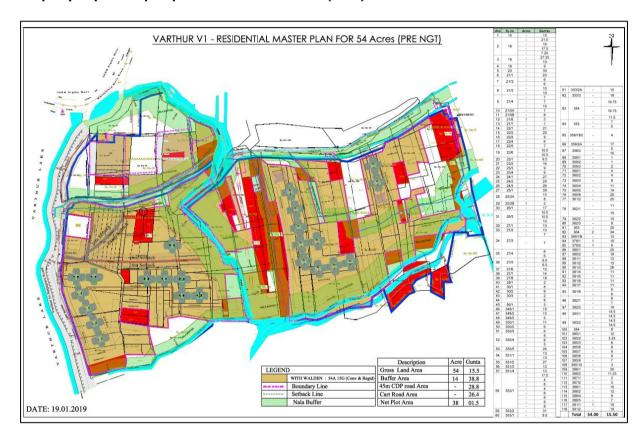


Appendix 3: Information Supplied

We have been supplied with the following information by the client:

Sr. No	Information	Source
I	Area Statement	Client
2	Property Address	Client
3	Property Layout Map	Client

Property Layout Map as per Revised Master Plan (RMP) 2015 Buffer Zone Norms





Appendix 4: Instructions (Caveats & Limitations)

- 1. The Valuation Report (hereafter referred to as "Report") will not be based on comprehensive market research of the overall market for all possible situations. Cushman &Wakefield India (hereafter referred to as "C&WI") will cover specific markets and situations, which will be highlighted in the Report. C&WI will not be carrying out comprehensive field research based analysis of the market and the industry given the limited nature of the scope of the assignment. In this connection, C&WI will rely solely on the information supplied to C&WI and update it by reworking the crucial assumptions underlying such information as well as incorporating published or otherwise available information.
- 2. In conducting this assignment, C&WI will carry out analysis and assessments of the level of interest envisaged for the property under consideration and the demand-supply for the commercial sector(s) as applicable in general. C&WI will also obtain other available information and documents that are additionally considered relevant for carrying out the exercise. The opinions expressed in the Report will be subject to the limitations expressed below.
 - a. C&WI has adopted valuation method based on its own expertise and knowledge and endeavors to develop forecasts on demand, supply and pricing on assumptions that would be considered relevant and reasonable at that point of time. All of these forecasts will be in the nature of likely or possible events/occurrences and the Report will not constitute a recommendation Aayas Trade Services Pvt. Ltd, (hereafter referred to as the "Client") or its affiliates and subsidiaries or its customers or any other party to adopt a particular course of action. The use of the Report at a later date may invalidate the assumptions and bases on which forecasts have been generated and is not recommended as an input to a financial decision.
 - b. It should be noted that C&WI's value assessments will be based upon the facts and evidence available at the date of assessment. It is therefore recommended that the value assessments be periodically reviewed.
 - c. Changes in socio-economic and political conditions could result in a substantially different situation than those presented at the stated effective date. C&WI assumes no responsibility for changes in such external conditions.
 - d. In the absence of a detailed field survey of the market and industry (as and where applicable),
 C&WI will rely upon secondary sources of information for a macro-level analysis. Hence, no



- direct link is sought to be established between the macro-level understandings on the market with the assumptions estimated for the analysis.
- e. The services provided will be limited to assessment and will not constitute an audit, a due diligence, tax related services or an independent validation of the projections. Accordingly, C&WI will not express any opinion on the financial information of the business of any party, including the Client and its affiliates and subsidiaries. The Report will be prepared solely for the purpose stated, and should not be used for any other purpose.
- f. While the information included in the Report will be believed to be accurate and reliable, no representations or warranties, expressed or implied, as to the accuracy or completeness of such information is being made. C&WI will not undertake any obligation to update, correct or supplement any information contained in the Report.
- g. In the preparation of the Report, C&WI will rely on the following information:
 - Information provided to us by the Client and its affiliates and subsidiaries and third parties;
 - ii. Recent data on the industry segments and market projections;
 - iii. Other relevant information provided to us by the Client and its affiliates and subsidiaries at C&WI's request;
 - iv. Other relevant information available to C&WI; and
 - v. Other publicly available information and reports.
- 3. The Report will reflect matters as they currently exist. Changes may materially affect the information contained in the Report.
- 4. All assumptions made in order to determine the Valuation of the identified property(ies) will be based on information or opinions as current. In the course of the analysis, C&WI would be relying on information or opinions, both written and verbal, as current obtained from the Clients as well as from third parties provided with, including limited information on the market, financial and operating data, which would be accepted as accurate in bona-fide belief. No responsibility is assumed for technical information furnished by the third party organizations and this is bona-fidely believed to be reliable.
- 5. No investigation of the title of the assets will be been made and owners' claims to the assets will be assumed to be valid. No consideration will be given to liens or encumbrances, which may be against the assets. Therefore, no responsibility is assumed for matters of a legal nature.
- 6. The Client including its agents, affiliates and employees, must not use, reproduce or divulge to any third party any information it receives from C&WI for any purpose and should take all



reasonable precautions to protect such information from any sort of disclosure. The information or data, whether oral or in written form (including any negotiations, discussion, information or data) forwarded by C&WI to the Client may comprise confidential information and the Client undertakes to keep such information strictly confidential at all times.